### **DOCUMENTATION SET OUT**

# STANDARD LEGEND

LINES AND SYMBOLS	<u>EXISTING</u>	PROPOSED
DRAINAGE LINE AND PIT	-60-	
SUBSURFACE DRAIN	00000000	• • • F • • •
TRAVERSE & MARKED CHAINAGE	<b>—</b>	
UNMARKED TRAVERSE CHAINAGE		<b></b>
BENCH MARK	<b>A</b>	
STATE SURVEY MARK		
TRAVERSE STATION	Δ	

### COUNCIL DOCUMENTATION STAMPS

DESIGNER TO ATTACH RELEVANT WARNING STAMP FOR EACH DOCUMENTATION. BELOW ARE EXAMPLES OF SUTHERLAND SHIRE COUNCIL STANDARD WARNING STAMPS. DATES WITHIN STAMP TO BE UPDATED AS PER PROJECT DETAILS.

STAMPS TO BE POSITIONED ON THE PRINTED DRAWING IN THE VICINITY OF THE TITLE BLOCK AREA, PREFERABLY ON THE RIGHT HAND SIDE.

### WARNING

UNDERGROUND SERVICES HAVE BEEN PLOTTED FROM RECORDS SUPPLIED BY THE PUBLIC AUTHORITIES TO SUTHERLAND SHIRE COUNCIL IN LOCATIONS HAVE BEEN INTERPRETED

FROM THESE RECORDS AND ARE APPROXIMATE ONLY. EXTREME CAUTION SHOULD BE TAKEN BY PERSONS EXCAVATING.



## WARNING:

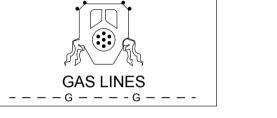
UTILITY SERVICES HAVE NOT BEEN SHOWN. IT IS THE RESPONSIBILITY OF THE CONTRACTOR TO ACCURATELY LOCATE AND PROTECT SERVICES WITHIN THE ROAD RESERVE OR DRAINAGE EASEMENT.

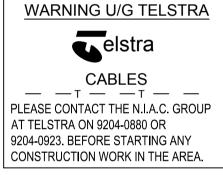


#### SHEET INDEX

			<u> </u>			
SHEET No.	SHEET TITLE	DETAIL No.	DETAIL TITLE	PREV. DETAIL REF.	ISSUE NO.	ISSUE DATE
			SHEET INDEX			
00	COVER SHEET		PRELIMINARY WORKS GENERAL NOTES		-	15/12/2017
			COUNCIL DOCUMENTATION STAMP			
01	TREE PROTECTION	1	TREE PROTECTION ZONE			
		2	TREE ARMOUR		-	15/12/2017

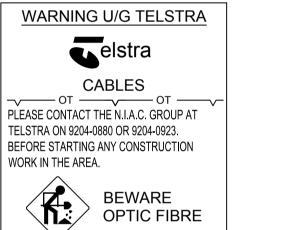






WARNING U/G ELECTRICITY

**POWER CABLES** -···— E — ··· — E — ··· —



### COUNCIL APPROVAL STAMPS

WORK IN THE AREA.

DESIGNERS MUST OBTAIN APPROVAL FROM RELEVANT PROPERTY OWNER WHEN SCOPE OF WORK AFFECTS OTHER PROPERTY/LAND OWNER. APPROVAL MUST BE OBTAINED PRIOR COMMENCEMENT OF WORKS.

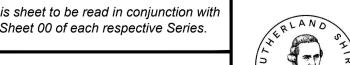
DESIGNERS MUST OBTAIN APPROVAL FROM RELEVANT SUTHERLAND SHIRE COUNCIL ASSET OWNERS PRIOR COMMENCEMENT OF WORK. FOR DEVELOPMENT FRONTAGE WORKS, RELEVANT APPROVALS TO BE COORDINATED WITH AUTHORISED PUBLIC ASSETS ENGINEERS.

I HAVE EXAMINED THESE DRAWINGS SHOWING WORKS PROPOSED TO BE CARRIED OUT BY COUNCIL WHICH AFFECT MY PROPERTY AT No. 123, STREET NAME, SUBURB I HAVE NO OBJECTIONS TO THE WORKS PROPOSED AS SHOWN ON THE DRAWINGS. I DO NOT REQUIRE COUNCIL TO CARRY OUT ANY ADDITIONAL WORK ON MY PROPERTY. I GIVE PERMISSION FOR COUNCIL'S WORKMEN AND AGENTS, PLANT AND EQUIPMENT TO ENTER UPON MY LAND TO CARRY OUT THE PROPOSED WORKS. SIGNED WITNESS.

I HAVE EXAMINED THESE DRAWINGS, VISITED THE SITE AND ADVISE THAT THE DRAWINGS ARE ACCEPTABLE. PUBLIC DOMAIN ASSETS MANAGER

					This sheet to be read in conjunction with
					Sheet 00 of each respective Series.
					All 1 - 1 - 1 - 1 - 1 - 1 - 1
					All drawings are owned by Sutherland Shire Council. Issue of AutoCAD
-	PDTM ORIGINAL ISSUE	G. LUCAS	S. CHAPMAN	15/12/2017	drawings must be authorised by
<b>©</b>	STATUS AND REVISION DESCRIPTION	CHECKED	APPROVED	DATE	Manager of Design Services.

DATED

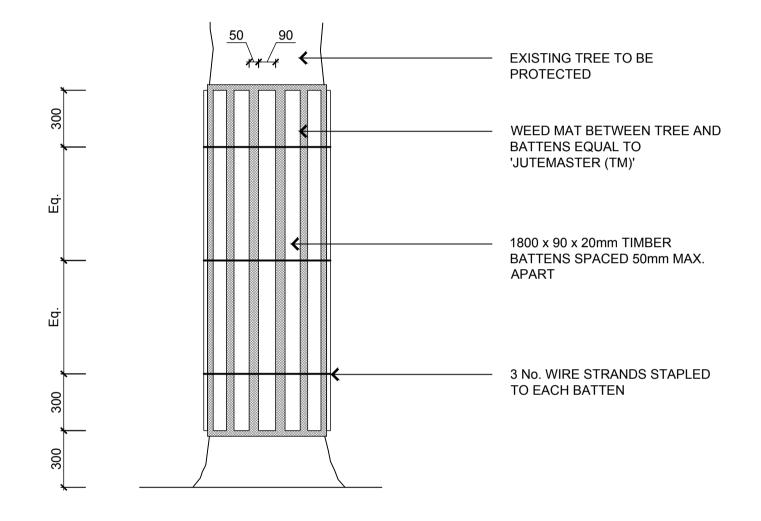


PUBLIC DOMAIN TECHNICAL MANUAL (PDTM) STANDARD DRAWINGS - PRELIMINARIES **COVER SHEET** 

FILE: \Public Domain Design Manuals\_CP06771374\PDTM Drawings\CAD\...\1-PRELIMINARIES.dwg - PRINTED: 8:51:40 AM 19/12/17

TO FUTURE DETAIL

1 TREE PROTECTION ZONE
Section - Scale 1:20



2 TREE ARMOUF Section - Scale 1:20

					This
					SI
					All
-	PDTM ORIGINAL ISSUE	A. URIO	S. CHAPMAN	15/12/2017	0
Ф	STATUS AND REVISION DESCRIPTION	CHECKED	APPROVED	DATE	

This sheet to be read in conjunction with Sheet 00 of each respective Series.

All drawings are owned by Sutherland Shire Council. Issue of AutoCAD drawings must be authorised by Manager of Design Services.



PUBLIC DOMAIN TECHNICAL MANUAL (PDTM)
STANDARD DRAWINGS - PRELIMINARIES
TREE PROTECTION

CHAPTER No.

PART C

FILE: \Public Domain Design Manuals\_CP06771374\PDTM Drawings\CAD\...\1-PRELIMINARIES.dwg - PRINTED: 8:51:45 AM 19/12/17

FOR INFORMATION

SERIES No.

SHEET No.

01